





Briefing on the work of GEBCO



What is GEBCO?

GEBCO aims to provide the most authoritative publicly-available bathymetry of the world's oceans.


It operates under the joint auspices of the International Hydrographic Organization (IHO) and the Intergovernmental Oceanographic Commission (IOC) of UNESCO



What is GEBCO?

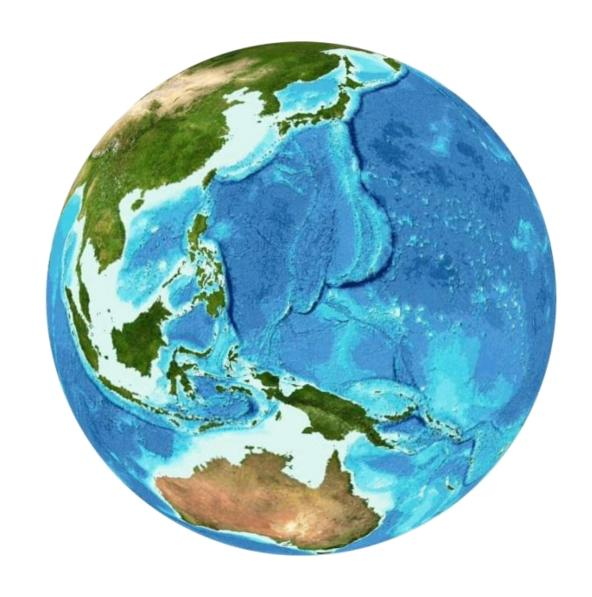
GEBCO's work is directed by a *Guiding Committee* and supported by *sub-committees* and *ad hoc working groups*:

- Technical Sub-Committee for Ocean Mapping (TSCOM)
- Sub-Committee for Undersea Feature Names (SCUFN)
- Sub-Committee for Regional Undersea Mapping (SCRUM)
- Outreach Working group
- IHO-IOC GEBCO Cook Book Working group



GEBCO Products

- Global gridded bathymetric data
 - GEBCO 2014: 30 arc-second grid
 - GEBCO 2019 15 arc-second grid
- Gazetteer of Undersea Feature Names
- Digital Atlas
- Grid viewing software
- Printable maps
- Web Map Service (WMS)
- IHO-IOC GEBCO Cook Book









Capacity-building Initiative: Postgraduate Certificate in Ocean Bathymetry





Funded by:

The Nippon Foundation of Japan



Taught at:

The Center for Coastal and Ocean Mapping / Joint Hydrographic Center; University of New Hampshire, USA

Training a new generation of scientists and hydrographers in ocean bathymetry


















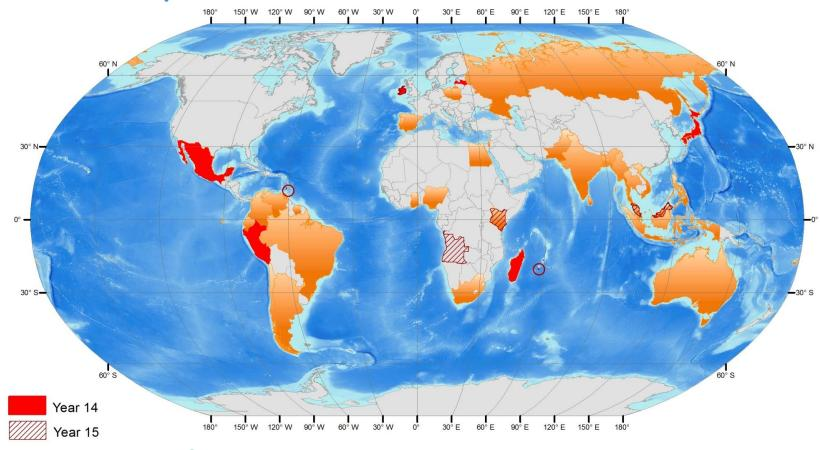




Capacity-building Initiative: Nippon Foundation / GEBCO Alumni







90 Scholars from 40 coastal states over last 15 years!





GEBCO-NF Alumni Team

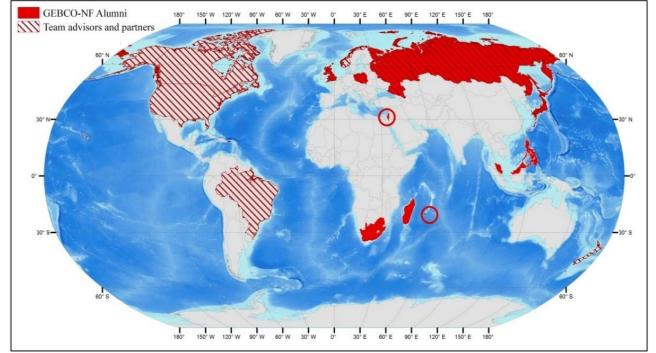













































The Nippon Foundation – GEBCO Seabed 2030 Project



Vision Established through 2016 Forum for Future Ocean Floor Mapping



Project Announced at 2017 UN Ocean Conference







Seabed 2030



A collaborative project between The Nippon Foundation and GEBCO to inspire the complete mapping of the world's ocean by 2030 and to compile all bathymetric data into the freely-available GEBCO Ocean Map.











- -The **Nippon Foundation** is a private Japanese-based, non-profit <u>grant-making organization</u> with a mission based around philanthropic activities to pursue global <u>maritime development</u> and assistance for <u>humanitarian work</u>.
- -The **General Bathymetric Chart of the Oceans (GEBCO)** organization operates under the joint auspices of the <u>International Hydrographic Organization</u> (IHO) and the <u>Intergovernmental Oceanographic Commission</u> (IOC) of UNESCO






Why are Bathymetry Data Important?



- Nautical charts
- Oil and gas exploration
- Safety and storm surge/tsunami inundation models
- Ecosystem identification and management
- Emergency response
- Satellite verification models

- Ocean Models
- Coastal/Marine Spatial Planning
- Coastal Hazard Assessment
- Ocean Exploration
- Coastal Change Analysis
- Sea Level Rise Mitigation
- New Energy Siting
- Marine heritage









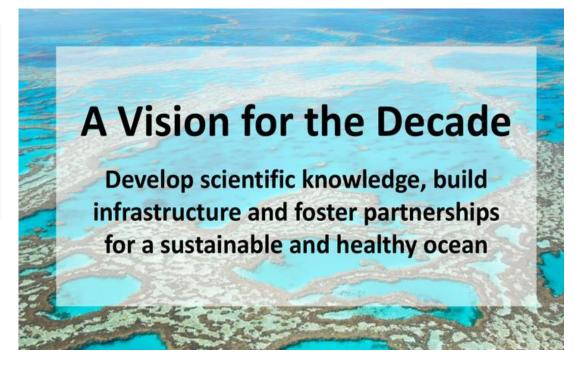
The UN Decade of Ocean Science for Sustainable Development (2021-2030)



CONSERVE AND SUSTAINABLY USE THE OCEANS, SEAS AND MARINE RESOURCES FOR SUSTAINABLE DEVELOPMENT



SDG14 will not be achievable without a comprehensive map of the world ocean floor











nited Nations Intergovernmen
Scientific and Oceanographic
Organization Commission





Seabed 2030 Strategy



Partnership

• Work with all stakeholders to form a global coalition dedicated to giving the world a complete GEBCO Ocean Map.

Sharing and acknowledging

• Encourage and facilitate the sharing of bathymetric data, giving due acknowledgement to Partners and data contributors.

Invest in human capacity development

• Invest in capacity development to increase skills and greater capacity in ocean mapping, and meet growing needs of big data analysis and visualization.

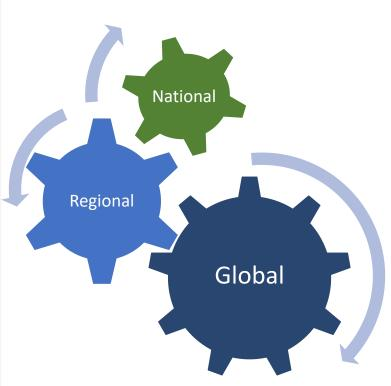
Leverage technology innovation

 Work with technology partners to apply new mapping and data analysis techniques to support Seabed 2030's mission.



Seabed 2030 Regional Data Assembly







Seabed 2030: Data Centers





Data Sources: Power of the Crowd

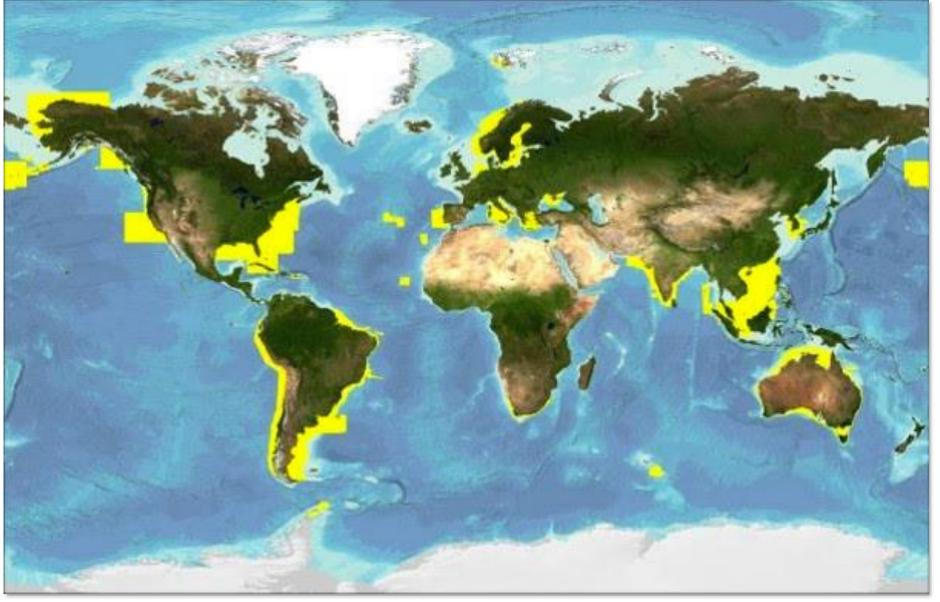
- Government
 - Survey Vessels
- Academic
 - Research Vessels
- Industry
 - Survey Vessels
 - Cruise Ships
 - Fishing Boats
- Public
 - Private Boats and Yachts
 - Recreational Mariners





ENC Data Contributions to GEBCO







Coordinating with IBCs



- Seabed 2030 Atlantic/Indian Oceans Data Center
 - IBC of the Caribbean Sea & Gulf of Mexico (IBCCA)
 - IBC of the Central Eastern Atlantic (IBCEA)
 - IBC of the Mediterranean (IBCM)
 - IBC of the Western Indian Ocean (IBCWIO)
- Seabed 2030 South & West Pacific Data Center
 - IBC of the South Eastern Pacific (IBCSEP)
- Seabed 2030 Arctic/North Pacific Data Center
 - IBC of the Arctic Ocean (IBCAO)
 - IBC of the Caribbean Sea & Gulf of Mexico (IBCCA)
- Seabed 2030 Southern Ocean Data Center
 - IBC of the Southern Ocean (IBCSO)

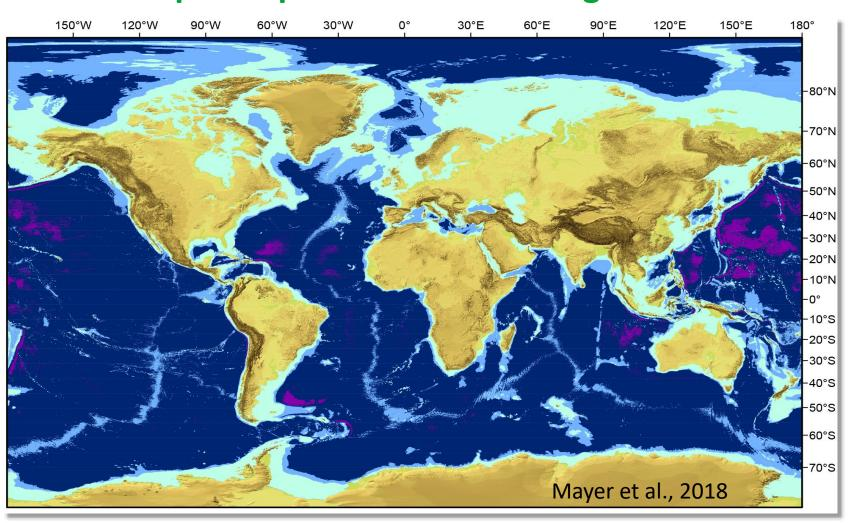





What does "100% mapped" mean?



Depth-dependent resolution goals



- 100x100 m (0-1500 m)
- 200x200 m (1500-3000 m)
- 400x400 m (3000-5750 m)
- 800x800 m (5750-11000 m)

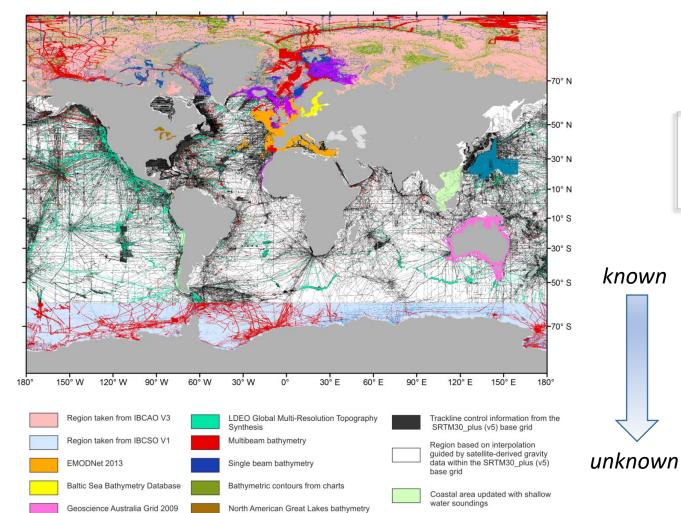




Olex AS data


How much of the ocean is mapped?





Regions based on pre-prepared grids, (first included in the GEBCO 08 Grid)





X: Data in GEBCO products

Y: Data that exists but are not yet integrated

- Public
- **Embargoed**

Z: Data that must be acquired



Completing the Map



Existing data not yet integrated

- Gather information about existing data even if embargoed
- Facilitate data sharing

New Data Acquisition

- Identify gaps in coverage
- Inform new acquisition
- Technology innovation
- Accelerate uptake of new technology



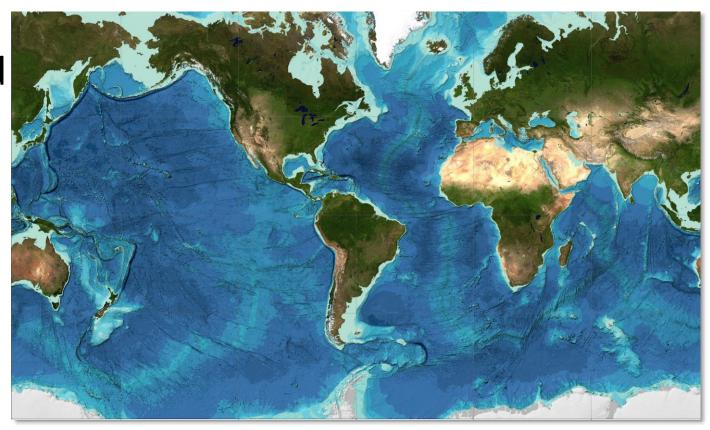




GEBCO 2019



- Released April 2019
- 15 arc second grid
- Coverage more than doubled
 - GEBCO 2014: 6% of goal
 - GEBCO 2019: 15% of goal
- Data from all sectors
 - Government
 - Academia
 - Industry
 - Private





How to participate



- Contribute information about existing data coverage
- Contribute data
 - Gridded data products
 - Points from ENCs
- Share information about future mapping plans
- Engage with Data Centers
- Support and promote GEBCO activities and products



seabed2030.org



